

General Certificate of Secondary Education Higher Tier June 2011

# Geography (Specification A)

40302H

Unit 2 Human Geography

Insert

## There is no source material printed on this page

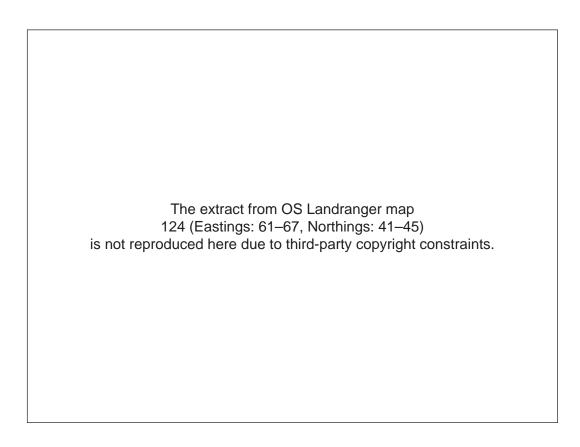


Figure 5







4

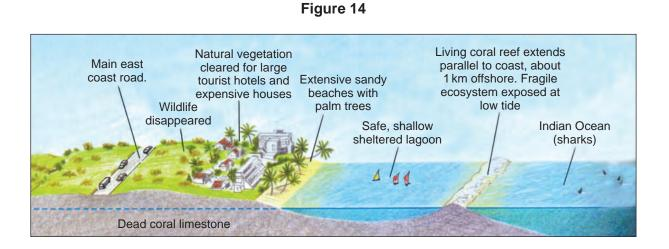


### OS Legend for Figure 7










#### Figure 15



#### ACKNOWLEDGEMENT OF COPYRIGHT-HOLDERS AND PUBLISHERS

Permission to reproduce all copyright material has been applied for. In some cases, efforts to contact copyright-holders have been unsuccessful and AQA will be happy to rectify any omissions of acknowledgements in future papers if notified.

- Figure 4: AS Geography Student Guide EdExcel B Unit 2 Philip Allan Updates
- Figure 7: Reproduced by permission of Ordnance Survey on behalf of HMSO. © Crown copyright 2009. All rights reserved. Ordnance Survey Licence number 100041328
- Figure 12: http://brain.naro.affrc.go.jp/e/Team/iam\_team\_robo03.html
- Figure 13b: Photo courtesy of the Exxon Valdez Oil Spill Trustee Council
- Figure 14: Adapted with permission of Nelson Thornes Ltd from New Key Geography for GCSE, David Waugh and Tony Bushell, ISBN 978-0-7487-6581-2, p.240
- Figure 15: www.unesco.org/csi/smis/siv/IndianOcean/seyopsurv-rep.jpg

Copyright © 2011 AQA and its licensors. All rights reserved.