

General Certificate of Secondary Education Higher Tier June 2012

Geography (Specification A)

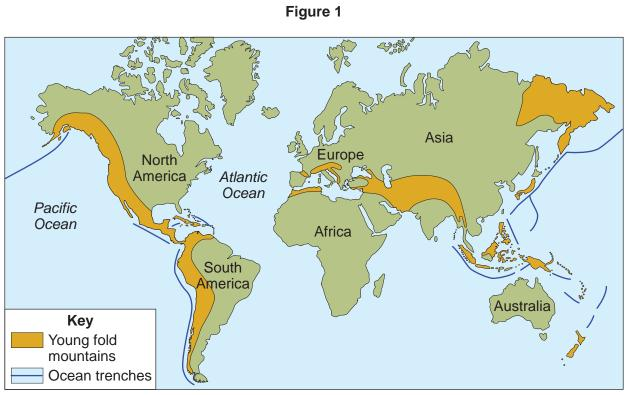
40301H

Unit 1 Physical Geography

Insert

Page 9 is a perforated sheet showing the key for the OS map extracts.

Detach Page 9 and use when referring to the OS map extracts.



Source: Understanding GCSE Geography by A Bowen & J Pallister, Reprinted by permission of Pearson Education Ltd.

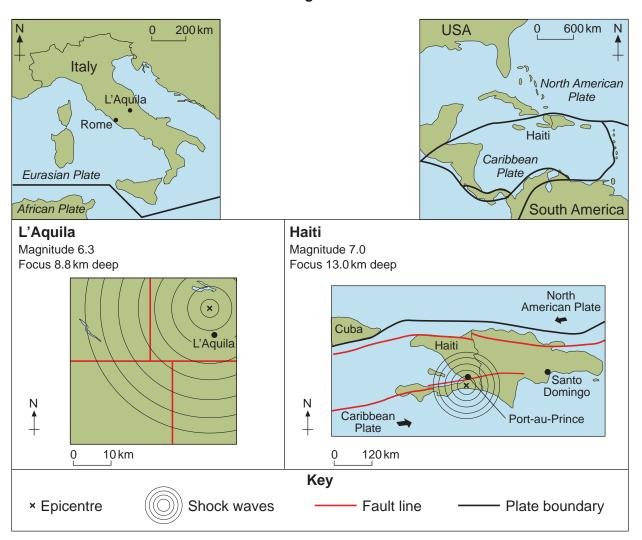
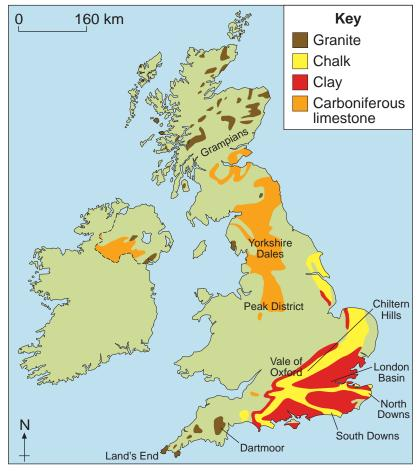


Figure 2



Source: Understanding GCSE Geography by A Bowen & J Pallister, Reprinted by permission of Pearson Education Ltd.

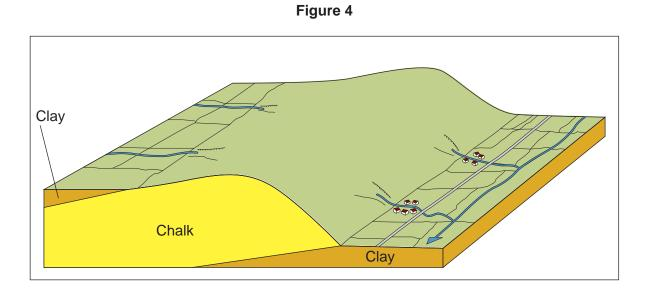


Figure 3

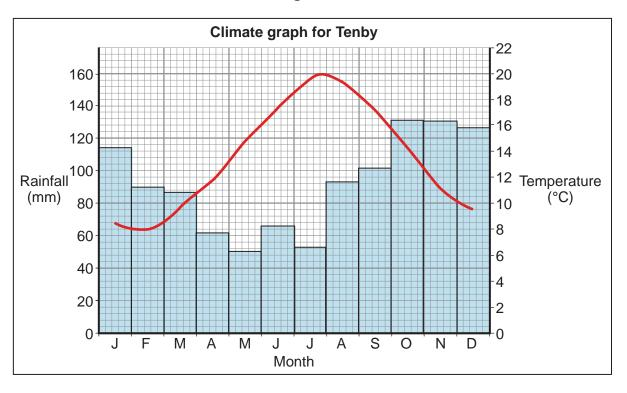
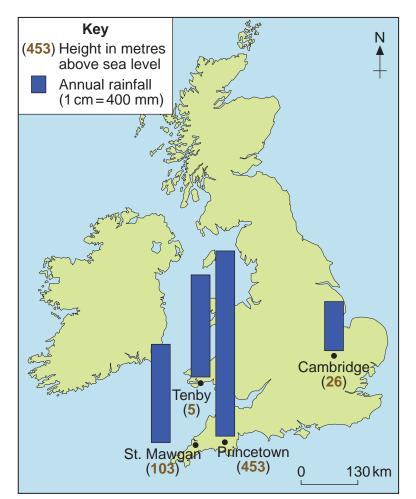


Figure 7a

Figure 7b




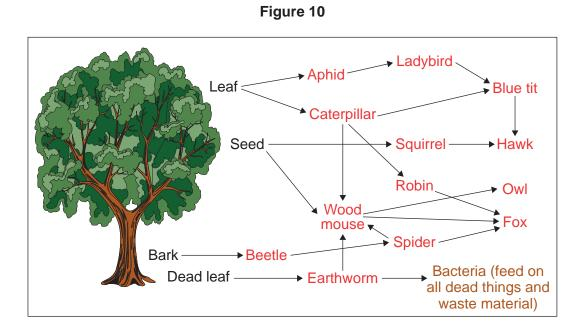
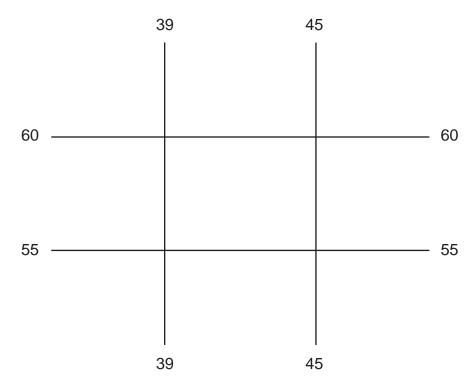


Figure 8





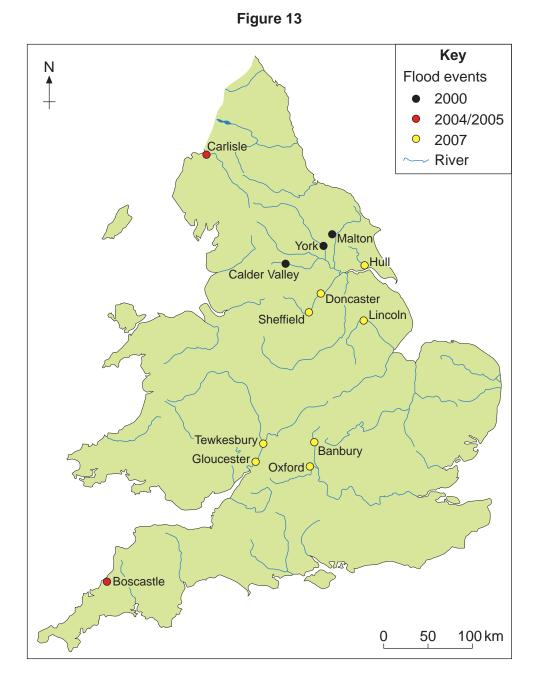
We are unable to reproduce the OS map extract of Carlisle here due to third-party copyright constraints.



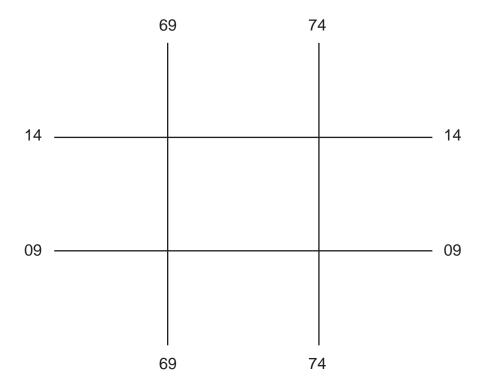
Extracted from OS Landranger Map 85, Carlisle & Solway Firth (Gretna Green)

OS Map Extract Key cannot be reproduced here due to third-party copyright constraints.

This page is intentionally blank



We are unable to reproduce the OS map extract of Cadair Idris here due to third-party copyright constraints.



Extracted from OS Landranger Map 124, Porthmadog & Dolgellau

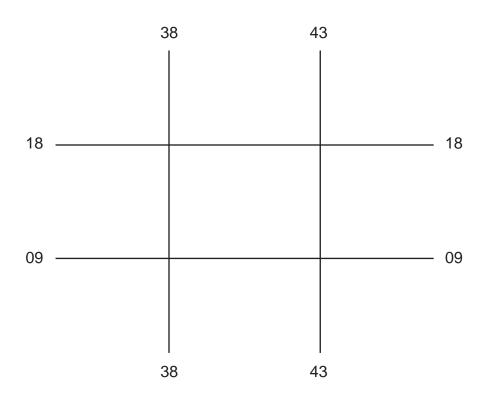
Figure 14



Figure 16



We are unable to reproduce the OS map extract of Spurn Head here due to third-party copyright constraints.



Extracted from OS Landranger Map 107, Kingston upon Hull (Beverley & Driffield)

Figure 17

Near the sea



Further inland



There is no source material printed on this page

16

ACKNOWLEDGEMENT OF COPYRIGHT-HOLDERS AND PUBLISHERS

Permission to reproduce all copyright material has been applied for. In some cases, efforts to contact copyright-holders have been unsuccessful and AQA will be happy to rectify any omissions of acknowledgements in future papers if notified.

Figure 1: Understanding GCSE Geography by A Bowen & J Pallister, Reprinted by permission of Pearson Educat Figure 2: L'Aquila:© Telegraph Media Group Ltd, 2009 Haiti: P.5, <i>The Independent</i> , 14/1/10 (www.independent.co.uk)	tion Ltd.
Figure 3: Understanding GCSE Geography by A Bowen & J Pallister, Reprinted by permission of Pearson Educat	tion Ltd.
Figure 4: Adapted with the permission of Nelson Thornes Ltd from <i>Geography: An Integrated Approach</i> , David Wa	augh,
ISBN: 978 1 408504 079, first published in 2009	
Figures 7a & 7b: © Crown Copyright 2011, the Met Office	
Figure 8: © NASA	
Figure 10: Geog. GCSE, by Anna King et al (OUP, 2006) copyright © Oxford University Press 2006, reprinted by pr	ermission of
Oxford University Press	
Figure 12: Reproduced by permission of Ordnance Survey on behalf of HMSO. © Crown copyright 2011. All right	ts reserved.
Ordnance Survey Licence number 100041328	
Figure 14: Reproduced by permission of Ordnance Survey on behalf of HMSO. © Crown copyright 2011. All right	ts reserved.
Ordnance Survey Licence number 100041328	
Figure 16: www.switzerland-trips.com/Wengen	
Figure 17: Reproduced by permission of Ordnance Survey on behalf of HMSO. © Crown copyright 2011. All right	ts reserved.
Ordnance Survey Licence number 100041328	
Figure 18: Keith Bartlett	