

General Certificate of Education Advanced Subsidiary Examination June 2011

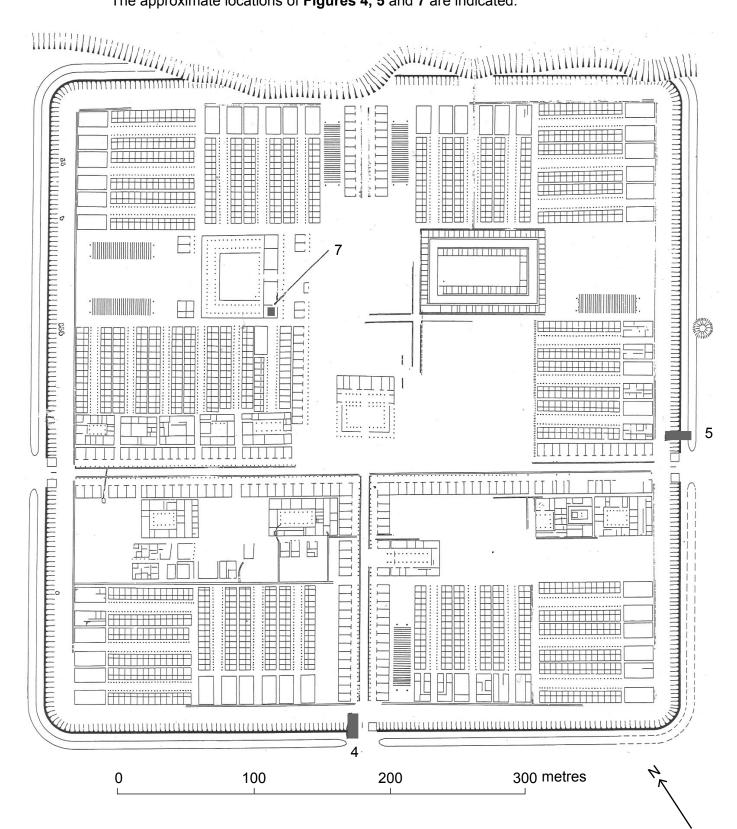
Archaeology

ARCH2

Unit 2 Archaeological Skills and Methods

Sources Booklet

Figure 1 Plan of Inchtuthil drawn using evidence from aerial photographs, the excavations and comparative data from other Roman military sites. The approximate locations of Figures 4, 5 and 7 are indicated.






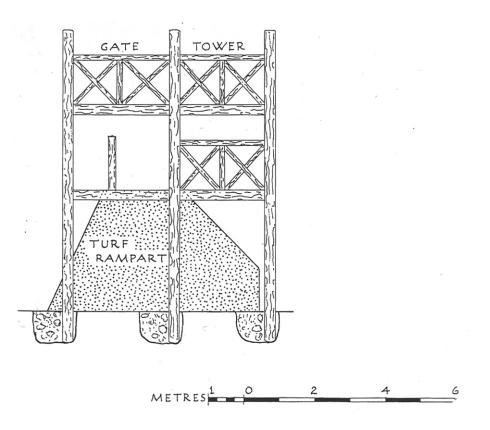
Turn over for the next source



Figure 3 General W Roy's map of Inchtuthil, 1755. (Reproduced from General Roy's book *Military Antiquities*.)








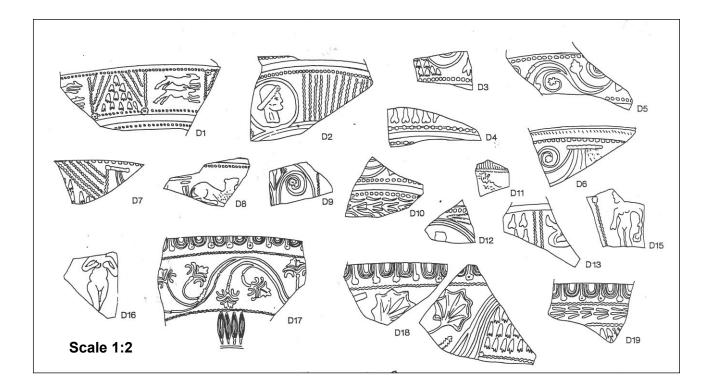
6

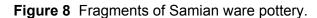
Figure 7(a) The nails and metal tyre found dumped in the timber-lined pit in the *fabrica* (see Figure 1 and Figure 7(b)). The scale rule is 24 inches (approximately 60cm) long.



Figure 7(b) The timber-lined pit in the *fabrica* where the nails and tyre in **Figure 7(a)** were found. Note also the *in-situ* nails at the sides of the pit.







END OF SOURCES

ACKNOWLEDGEMENT OF COPYRIGHT-HOLDERS AND PUBLISHERS Permission to reproduce all copyright material has been applied for. In some cases efforts to contact copyright-holders have been unsuccessful and AQA will be happy to rectify any omissions of acknowledgements in future papers if notified.

All Figures © Society for the Promotion of Roman Studies.

Copyright © 2011 AQA and its licensors. All rights reserved.